

INDIANA

- As of April 6, 2018 there are 60 (of 92) Indiana Counties using EPBs.
- 35 of these are Vote Centers
- 25 of these are Non-Vote Centers
- Hendricks (my county) first election was May of 2018





EPBs and DATA

- We can "monitor" the following in real time
- LINES
- EPB FUNCTIONALITY (connectivity, printers synced, charge level, etc)
- LOCATION ACTIVITY
- POLL WORKER ACTIVITY / COMMUNICATION
- TURNOUT



- REPORTING
- **BALLOTS**
- MESSAGES
- **POLL PADS**
- **VOTERS**
- **POLLING PLACES**
- **POLL WORKERS**
- **ELECTION SETUP**
- **ACCOUNT SETTINGS**
- ☐ LOGOUT

110,049 REGISTERED VOTERS



23,872 TOTAL CHECK-INS

5,638 5,725 18,234 **ELECTION DAY EARLY ABSENTEE** 0 0 ADDED **PROVISIONAL CANCELLED**

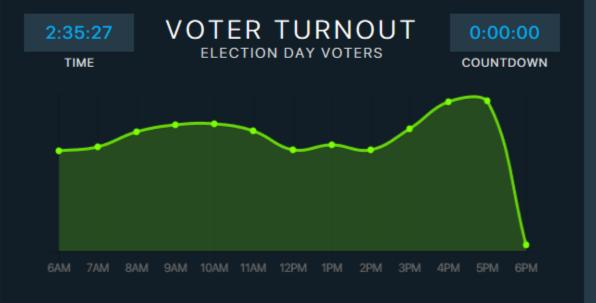
POLLING PLACES **STATUS**

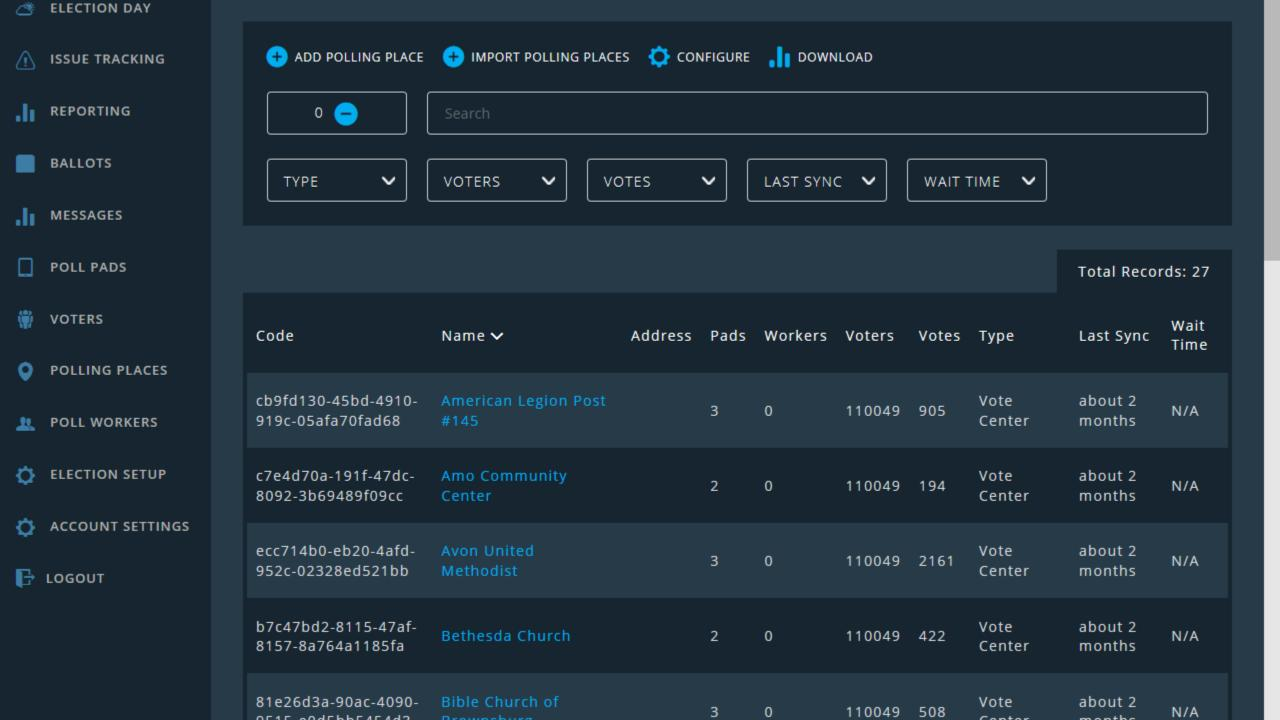


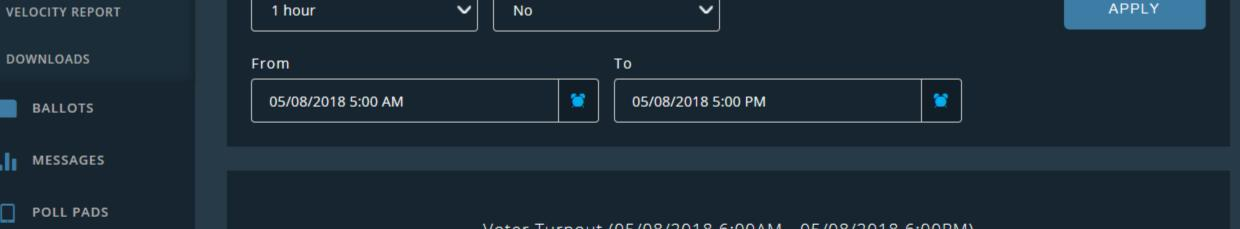
POLL PAD 70 IN USE















☐ LOGOUT



VOTERS

POLLING PLACES

POLL WORKERS

ELECTION SETUP

ACCOUNT SETTINGS












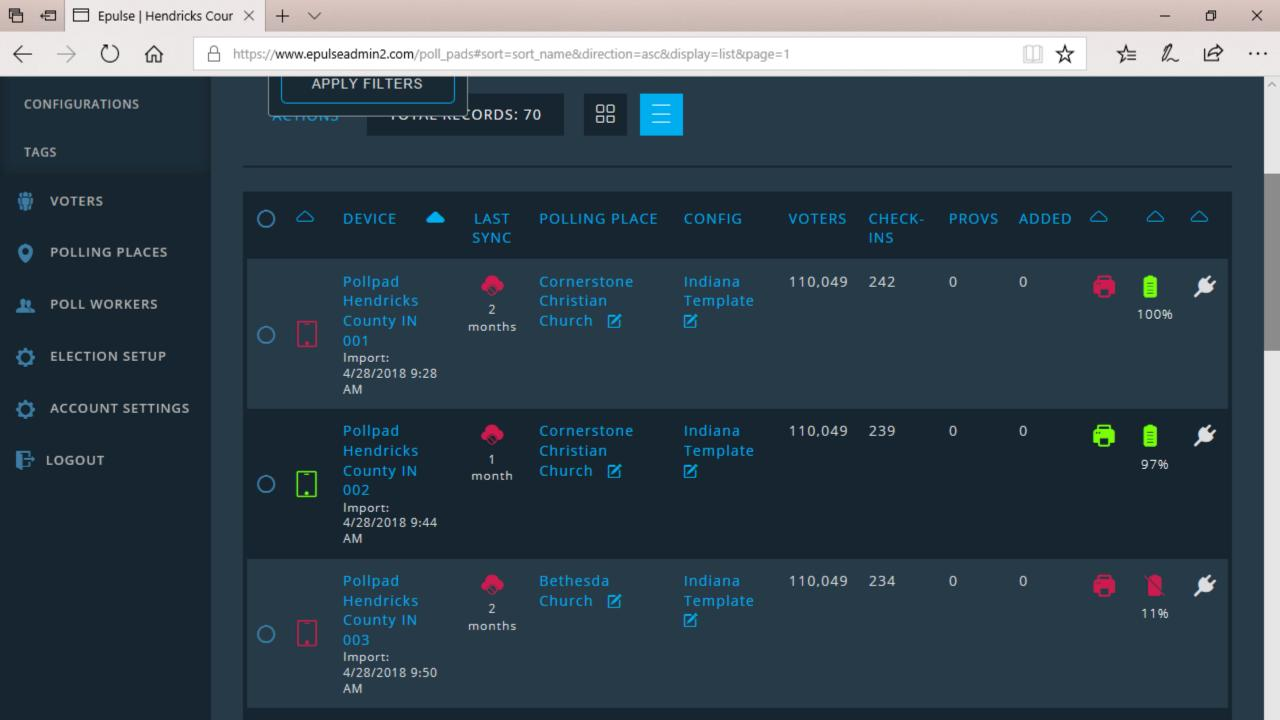














Voter Turnout by Precinct

County Name: Hendricks County

Election Name: 2018 Primary

Election

Election Type: Primary

Report:

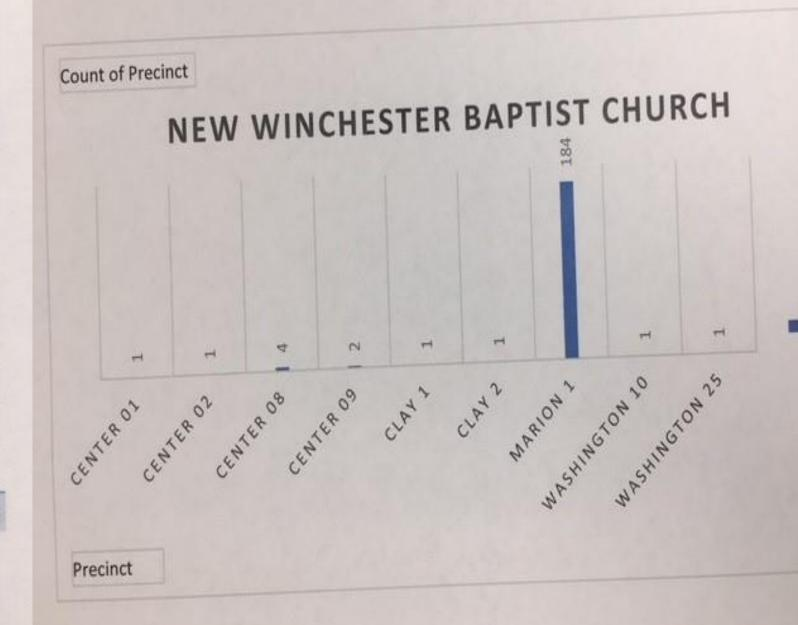
05/10/18 11:00 AM

Precinct	Number of Registered Voters	Number of Ballots Cast	Percentage of Voters
	0	0	0.0%
BROWN 1 COUNTY	966	150	15.53%
BROWN 2 COUNTY	623	124	19.9%
BROWN 2 BROWNS	8	0	0.0%
BROWN 3 COUNTY	1213	286	23.58%
BROWN 4 COUNTY	887	205	23.11%
BROWN 4 BROWNS	24	4	16.67%
BROWN 5 COUNTY	1608	224	13.93%
BROWN 5 BROWNS	3	0	0.0%
BROWN 6 BROWNS	1697	261	15.38%
BROWN 6 COUNTY	30	12	40.0%
BROWN 7 BROWNS	952	120	12.61%
BROWN 8 COUNTY	1607	347	21.59%
CENTER 01 DAN	911	251	27.55%
CENTER 01 COUNTY	2	1	50.0%
CENTER 02 DAN	1254	331	26.4%
CENTER 03 DAN	871	125	14.35%
CENTER 04 COUNTY	313	78	24.92%
CENTER 04 DAN	27	5	18.52%
CENTER 05 DAN	1172	194	16.55%
CENTER 05 COUNTY	17	1	5.88%
CENTER 06 DAN	911	283	31.06%
CENTER 06 COUNTY	1	1	100.0%
CENTER 07 COUNTY	720	184	25.56%
CENTER 07 DAN	117	23	19.66%
CENTER 08 COUNTY	621	157	25.28%
CENTER 09 COUNTY	714	155	21.71%
CENTER 10 DAN	1229	275	22.38%
CENTER 10 COUNTY	2	•	0.0%
CLAY 1 COUNTY	636	124	19.5%
CLAY 1 AMO	208	38	18.27%
CLAY 2 COUNTY	287	46	16.03%
CLAY 2 COATES	338	39	11.54%
EEL RIVER 1 NORTH SALEM	296	87	29.39%
EEL RIVER 2 COUNTY	825	205	24.85%
EEL RIVER 2 JAMES	18	•	0.0%
FRANKLIN 1 COUNTY	679	165	24.3%
FRANKLIN 1 STILES	177	47	26.55%
GUILFORD 01 PLAIN	647	112	17.31%
GUILFORD 02 PLAIN	459	56	12.2%
GUILFORD 03 PLAIN	697	106	15.21%
GUILFORD 04 PLAIN	612	101	16.5%
GUILFORD 05 PLAIN	872	176	20.18%
GUILFORD 06 PLAIN	890	154	17.3%
GUILFORD 07 PLAIN	890	243	27.3%

PIVOT TABLES

New Winchester Baptist Church

Row Labels	Count of Precinct	
CENTER 01	1	
CENTER 02	1	
CENTER 08	4	
CENTER 09	2	
CLAY 1	1	
CLAY 2	1	
MARION 1	184	
WASHINGTON 10	1	
WASHINGTON 25	1	
Grand Total	196	



FROM THIS

 Bulky poll books are eliminated (approx. 235)

 No more scanning voter signatures











- She has seen so many changes in her 60+ years serving as a poll worker
- Dimple was not ready for this new fangled contraption. Only the "young people" will use this
- This will never work







